
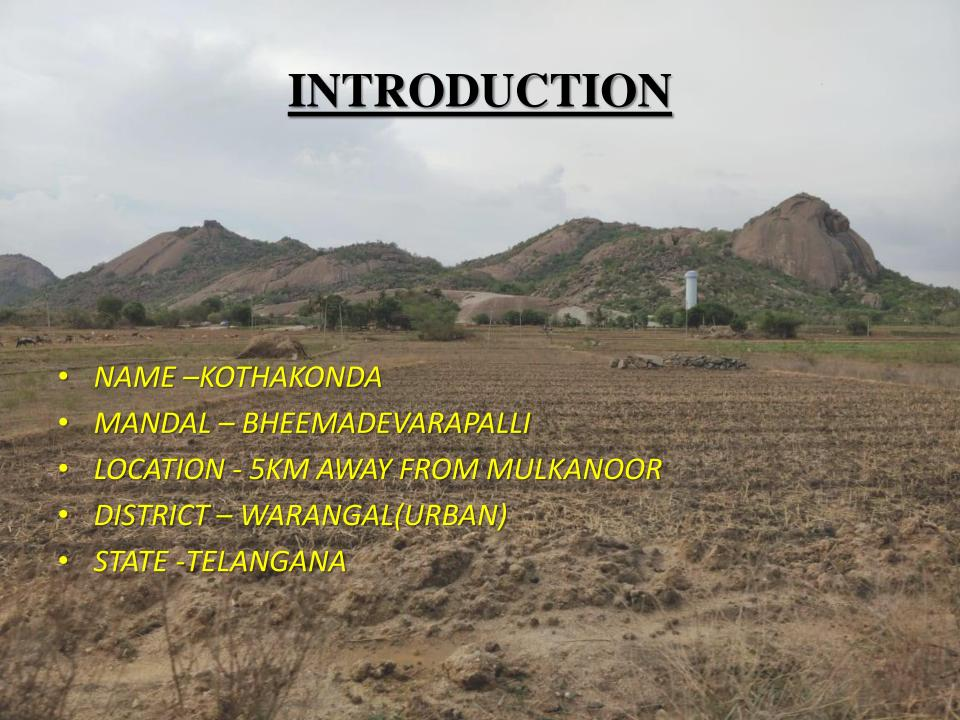
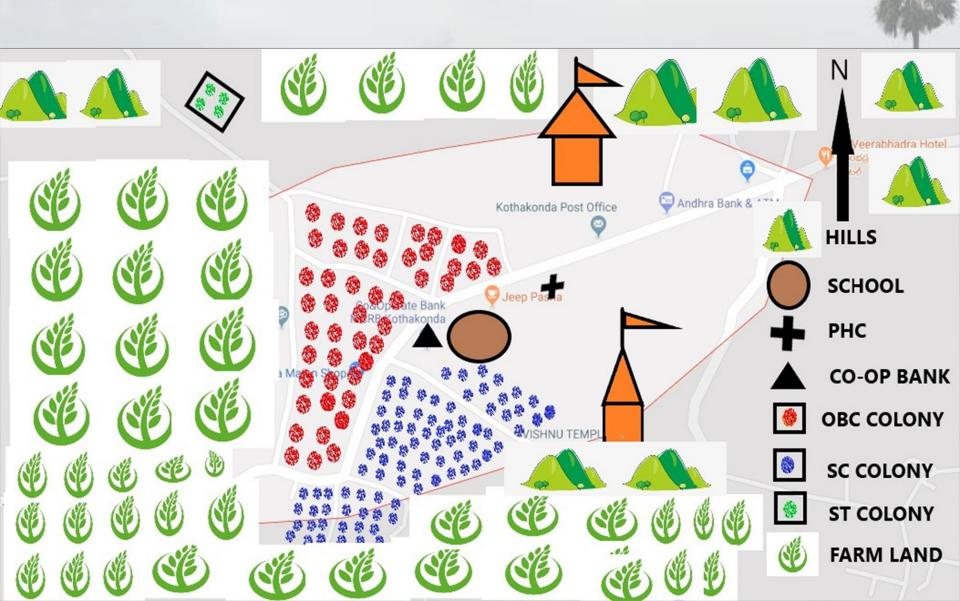
VILLAGE VISIT: KOTHAKONDA







SOCIAL MAP OF VILLAGE

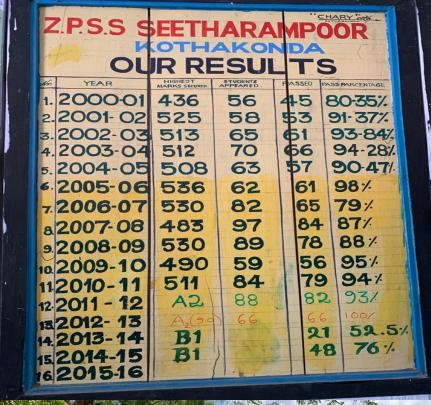


DEMOGRAPHY

- ❖ GEOGRAPHICAL AREA 15.04 SqKm
- POPULATION 4610
- **❖** MALE − 2334, FEMALE − 2276
- **❖** SEX RATIO − 975
- DENSITY 306 Per SqKm
- ❖ LITERACY RATE 64.84 %
- **❖** MALE − 75.45 %, FEMALE − 54.15 %













ISSUE - 2: AGRICULTURE

- **\$LAND USE PATTERN**
- **SOIL TYPES**
- *****CROPPING PATTERN





























SUGGESTIONS

- GOVERNMENT SHOULD TAKE A INITIATIVE TO MAKE SCHOOLS AS A UNIT OF LPG COONECTION ON SUBSIDIZED RATE.
- DRY AREA → NEEDS UPGRADATION OF IRIGATION FACILITY
- COMMUNITY SERVICE CENTER.
- LIQUOR FREE VILLAGE TO IMPROVE QUALITY OF LIFE AS A FAMILY.
- DEVELOPMENT OF ROCK CLIMBING DESTINATION

